









Appendix A Maps



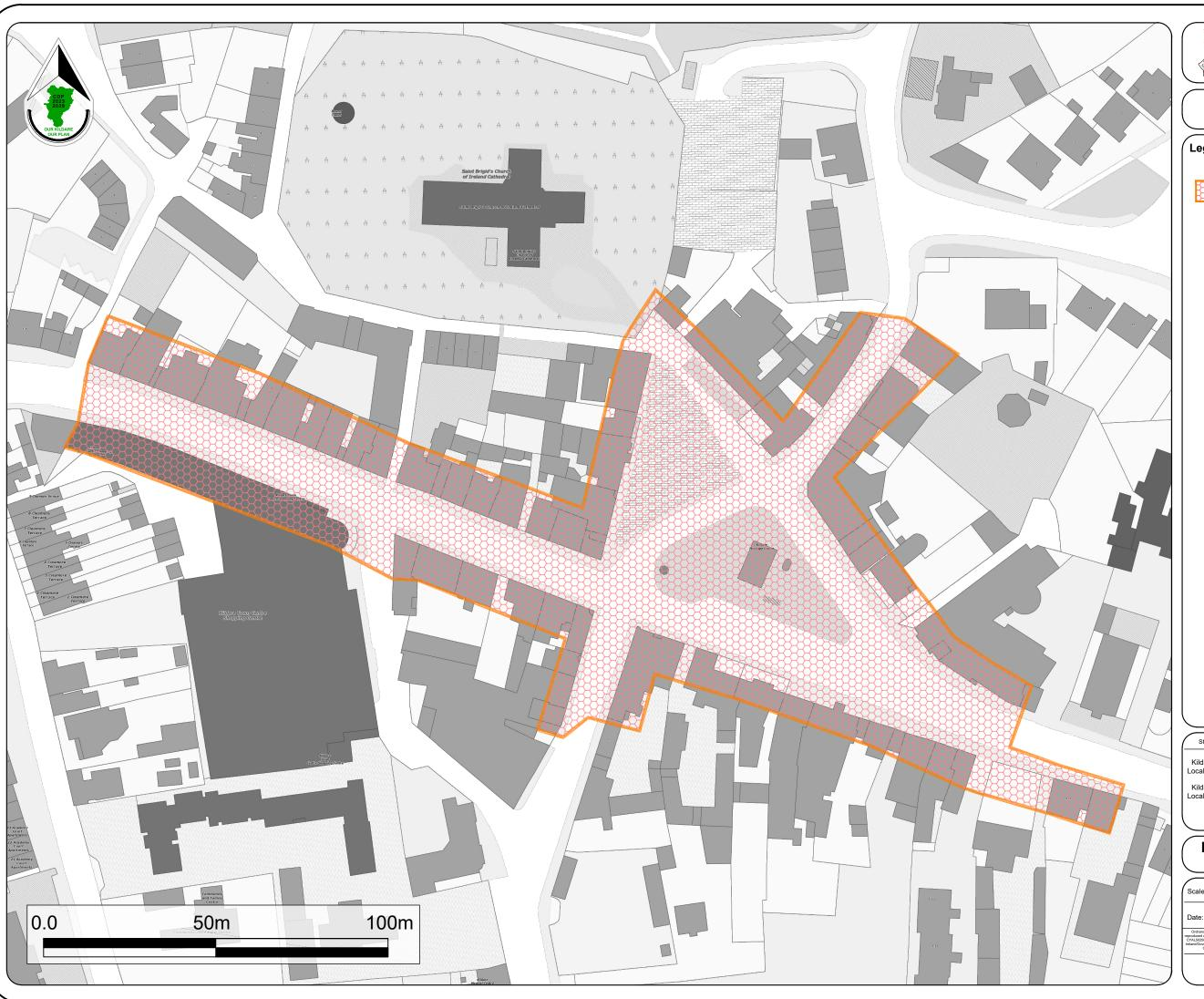


Maps

Map 5.1	Economic Development – Core Retail Area
Мар 6.1	Homes and Communities – Strategic Open Space
Мар 7.1	Movement and Transportation – Permeability Measures
Мар 7.2	Movement and Transportation – Cycling Measures
Мар 7.3	Movement and Transportation – Public Transport Measures
Мар 7.4	Movement and Transportation – Road Measures
Мар 7.5	Movement and Transportation – Car Parking Measures
Мар 8.1	Built Heritage and Archaeology
Map 8.2	Built Heritage and Archaeology – Town Centre
Map 8.3	Built Heritage and Archaeology – ACA Views
Map 8.4	Built Heritage and Archaeology – Scenic Routes and Protected Views
Мар 9.1	Natural Heritage and Green Infrastructure
Map 10.1	Infrastructure and Environmental Services – Surface Water Management
Map 10.2	Infrastructure and Environmental Services – Strategic Flood Risk Assessment
Map 10.2a	Infrastructure and Environmental Services – SFRA Land Use Zoning Underlay
Map 11.1	Land Use Zoning - published separately
Map 11.2	Implementation

The Kildare Town Local Area Plan 2023-2029 was adopted by the Elected Members of the Kildare Newbridge Municipal District on the 26th of October and is effective from the 6th December 2023.







Kildare County Council Planning & Strategic Development Department Áras Chill Dara, Devoy Park, Naas, Co Kildare.

Kildare Town Local Area Plan 2023 - 2029

Legend :



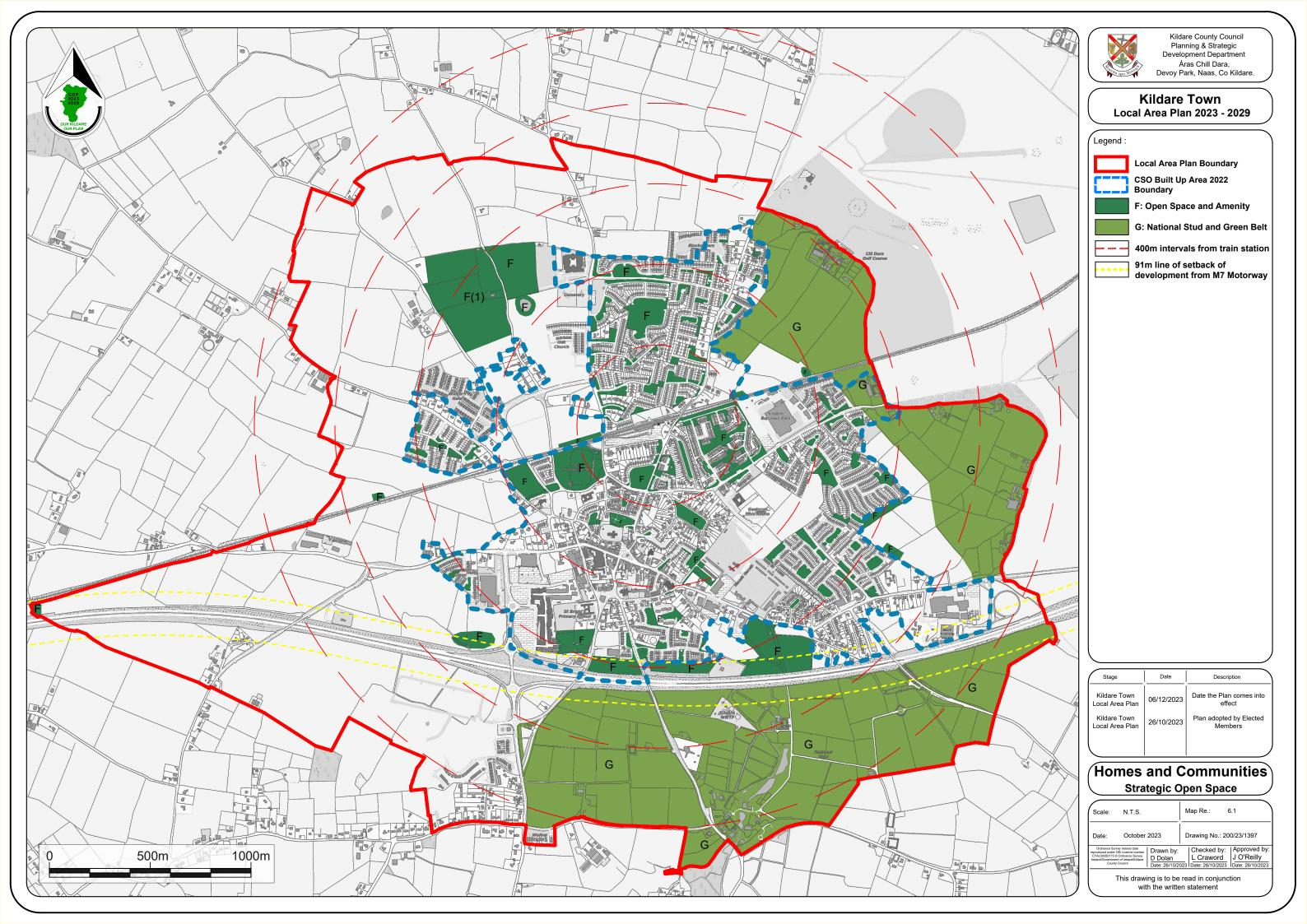
Core Retail Area

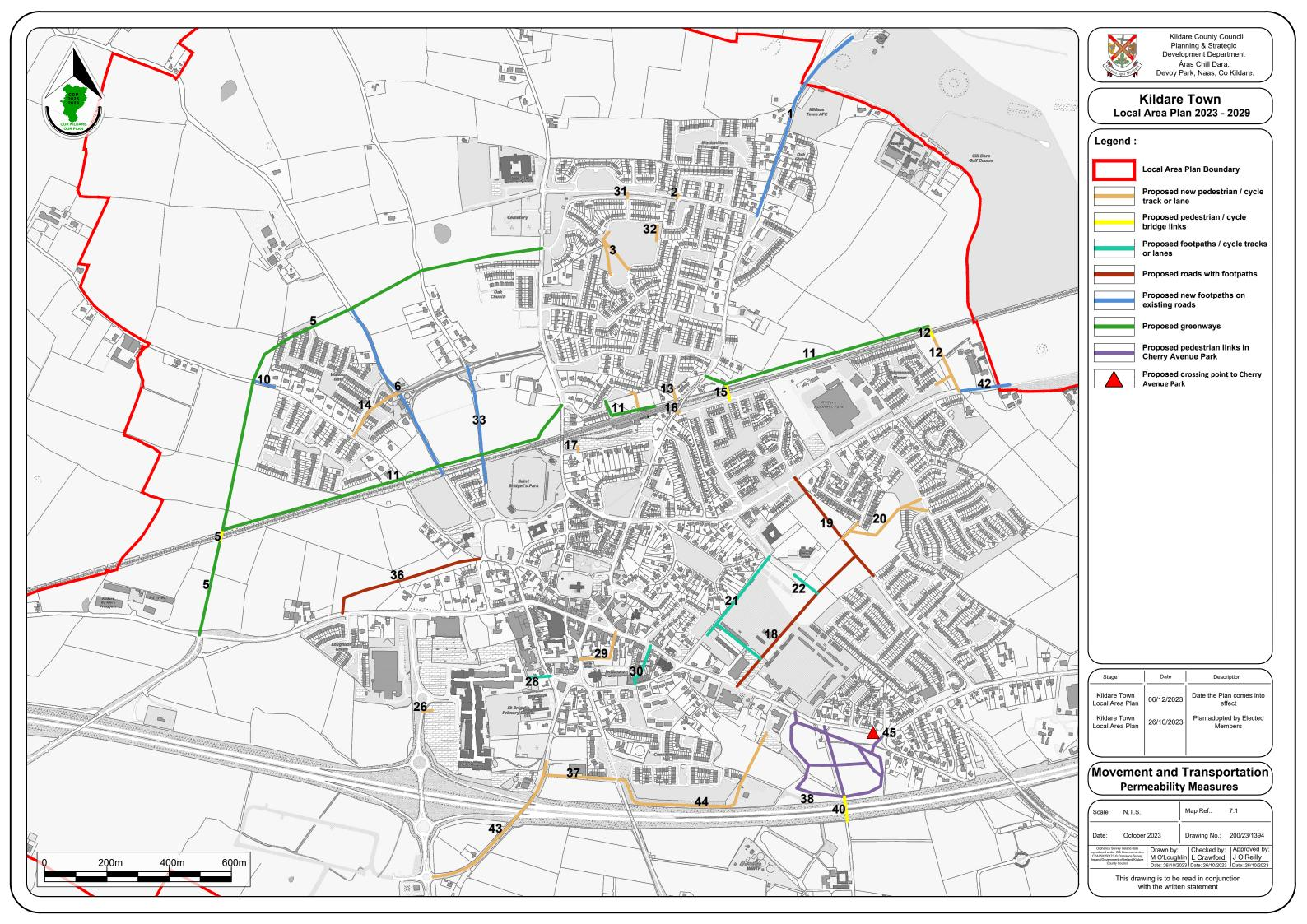
Stage	Date	Description
Kildare Town Local Area Plan	06/12/2023	Date the Plan comes into effect
Kildare Town Local Area Plan	26/10/2023	Plan adopted by Elected Members
		J

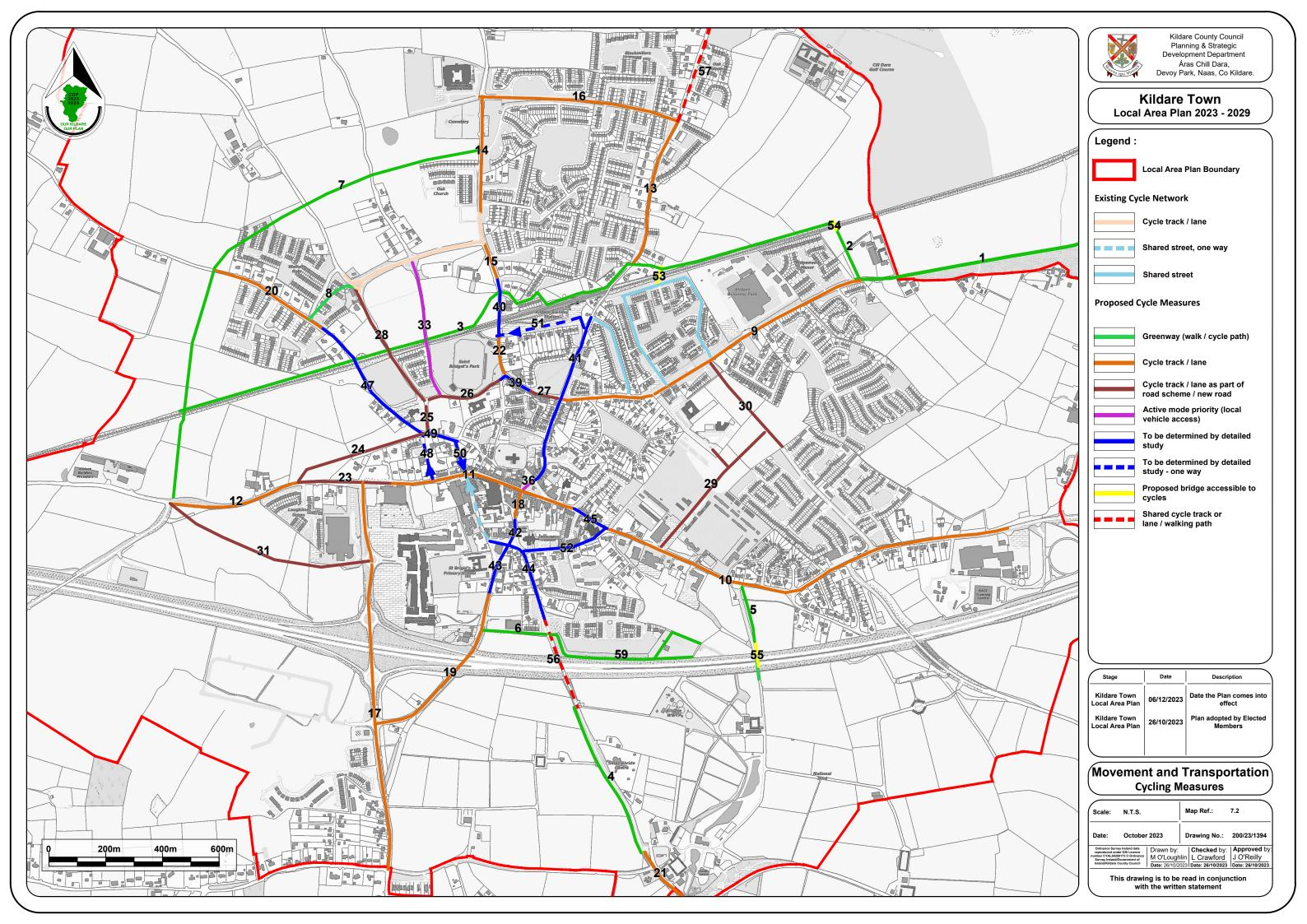
Economic Development Core Retail Area

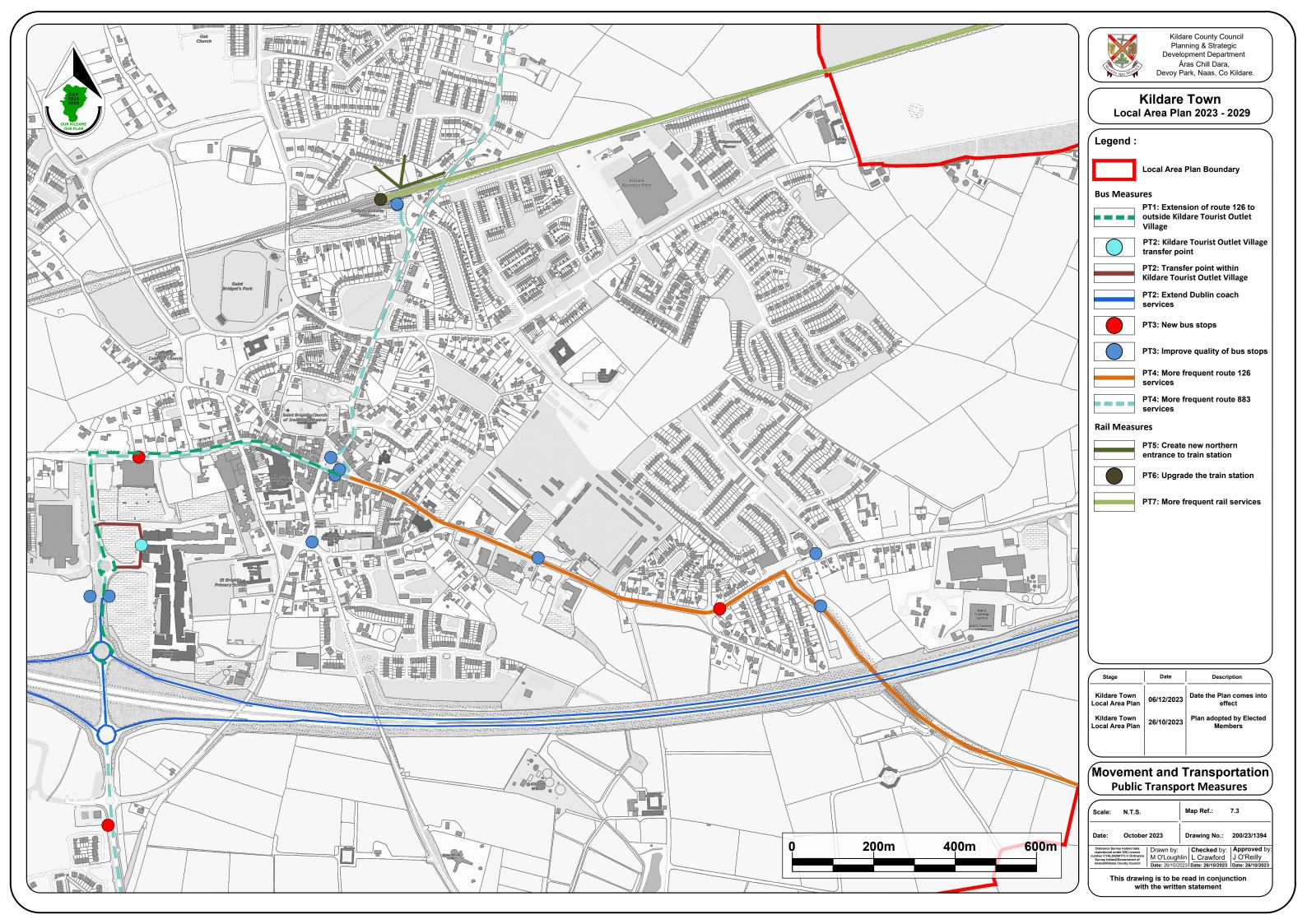
/ ~						
/	Scale:	N.T.S.		N	lap Ref.:	5.1
	Date:	October	2023	_	rawing No.:	200/23/1398
	reproduced under CYAL50250173 (Ireland/Governme	vey Ireland data OSi Licence number 0 Ordnance Survey nt of Ireland/Kildare	Drawn by: D Dolan		Checked by: L Crawford	Approved by J O'Reilly

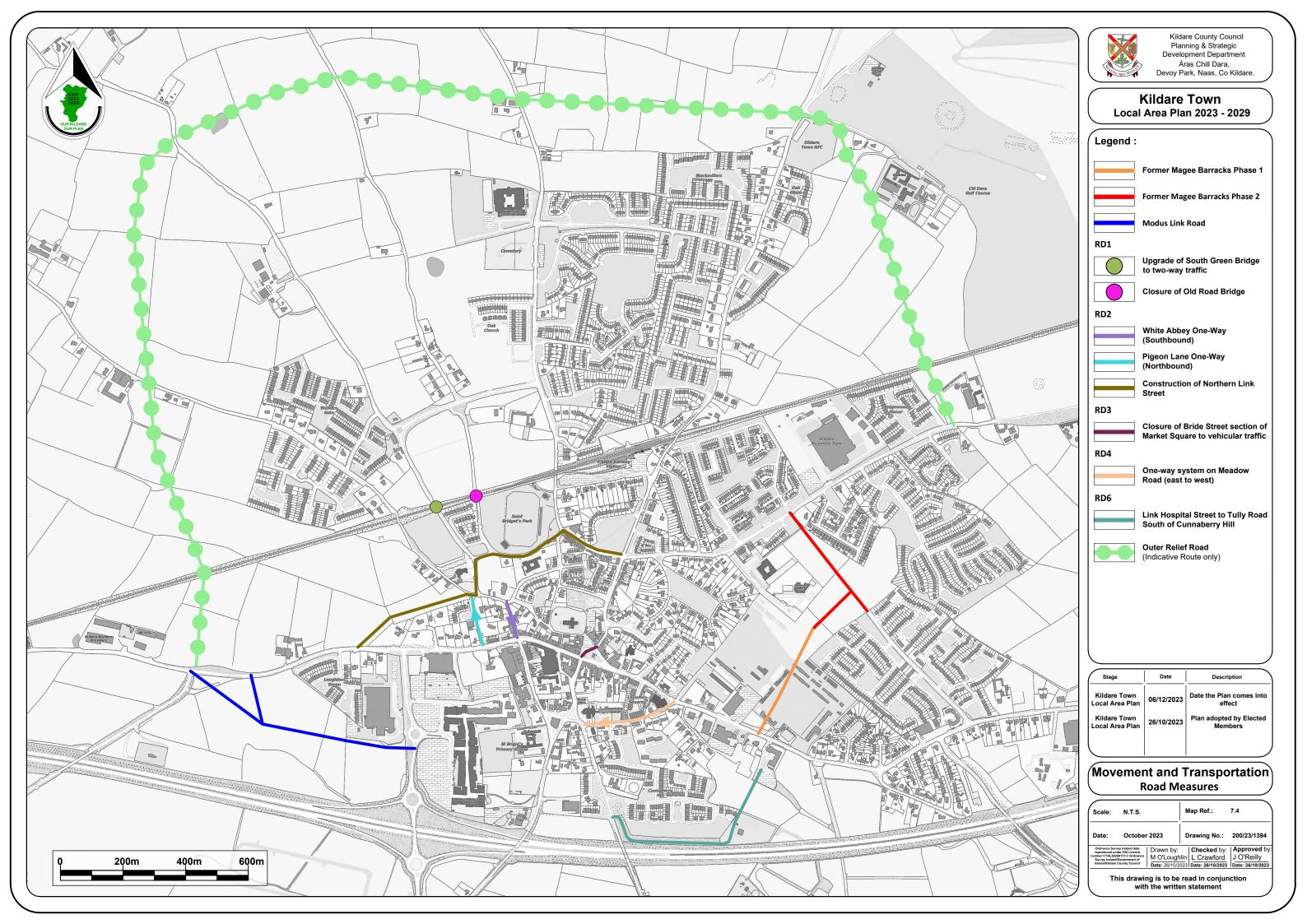
This drawing is to be read in conjunction with the written statement

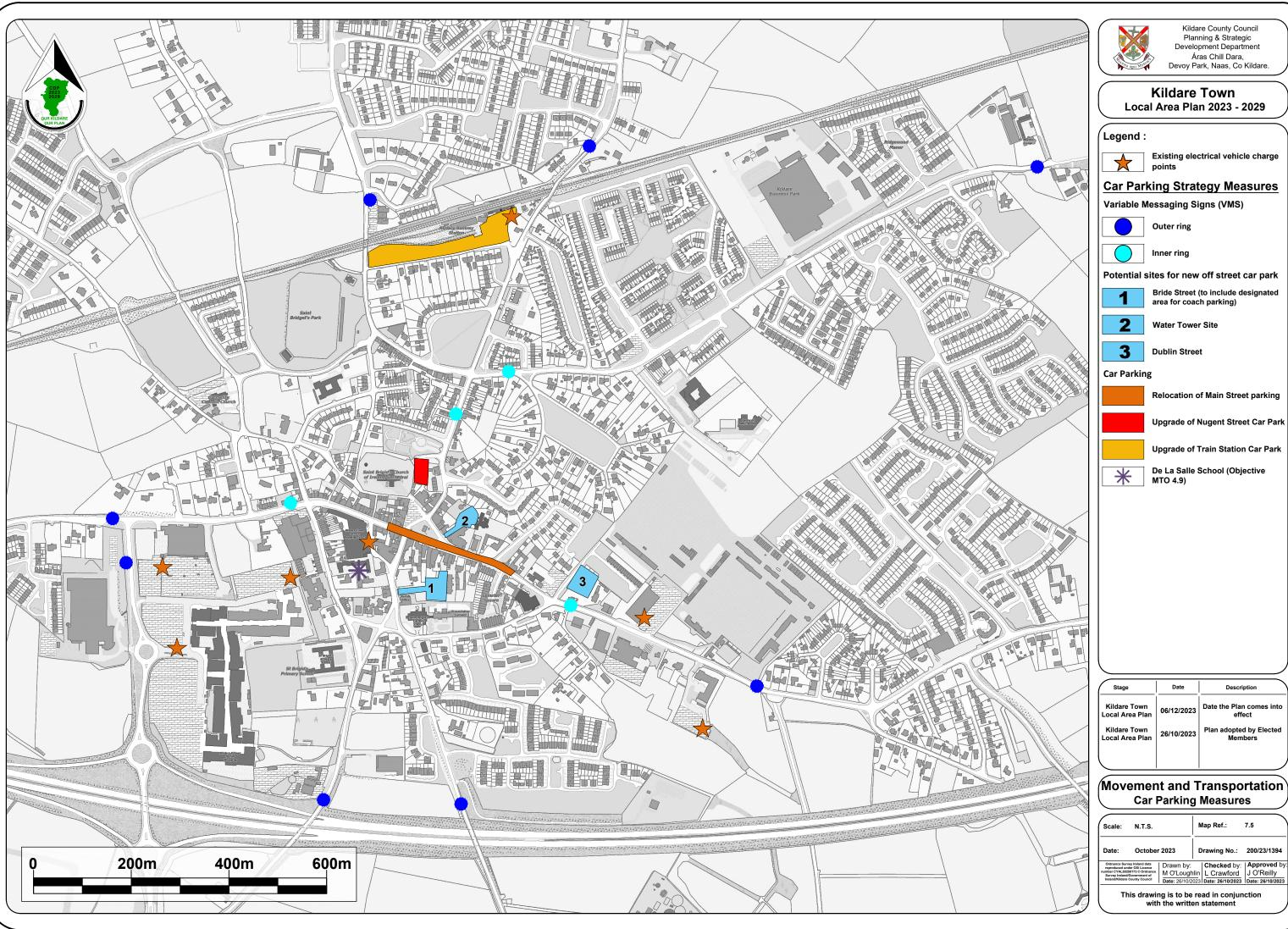












Planning & Strategic
Development Department
Áras Chill Dara,
Devoy Park, Naas, Co Kildare.

Kildare Town Local Area Plan 2023 - 2029

Existing electrical vehicle charge points

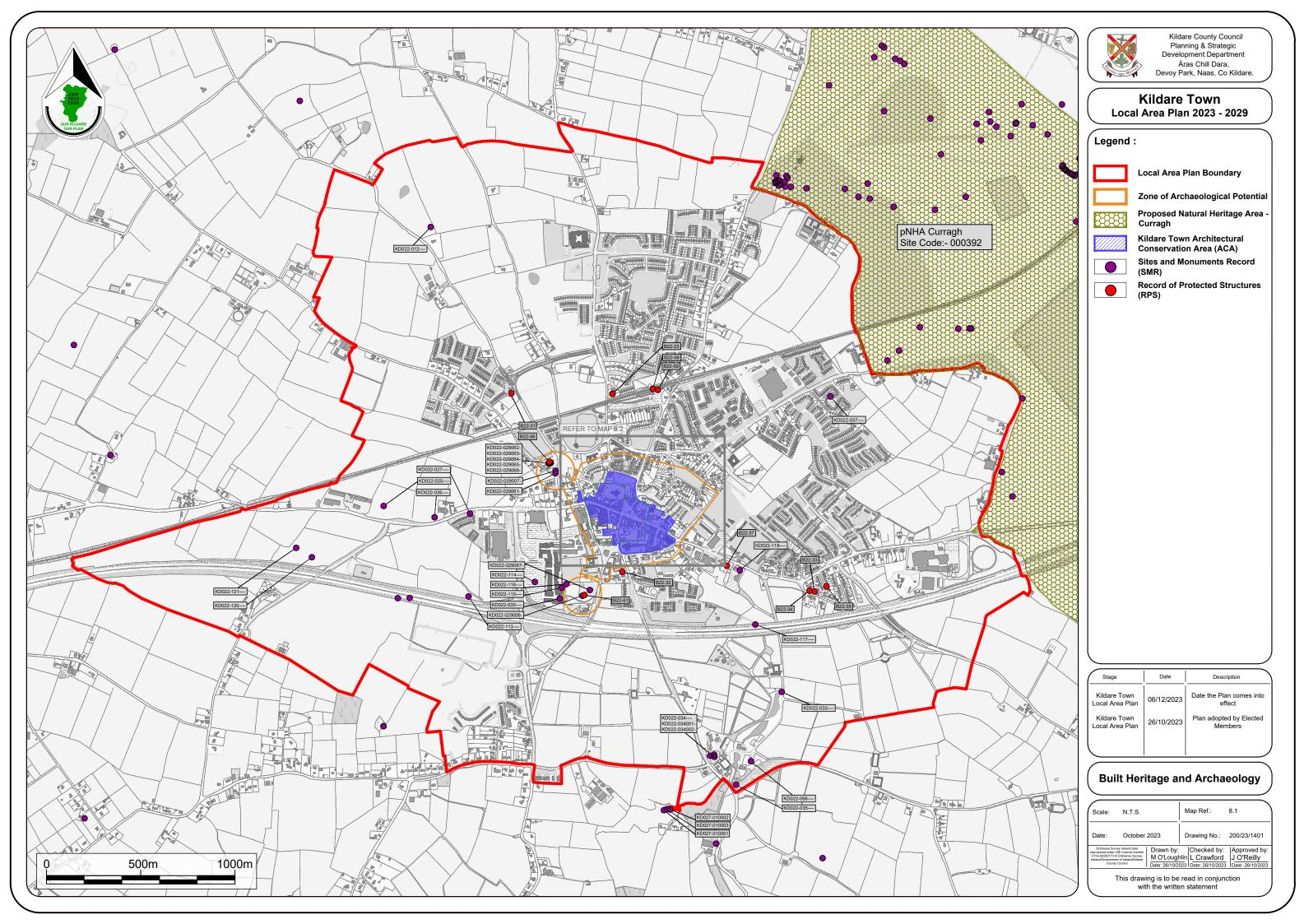
Relocation of Main Street parking

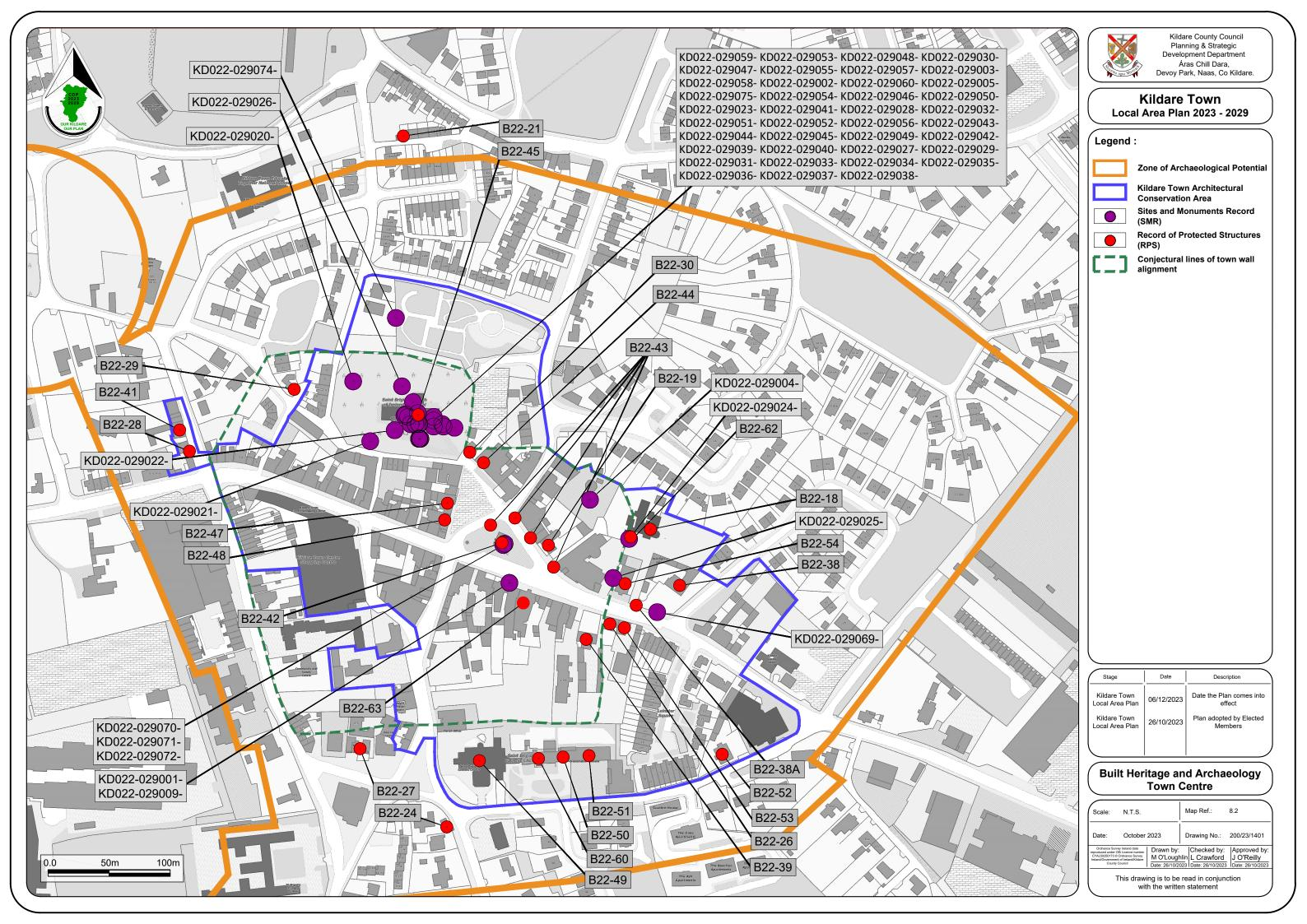
De La Salle School (Objective MTO 4.9)

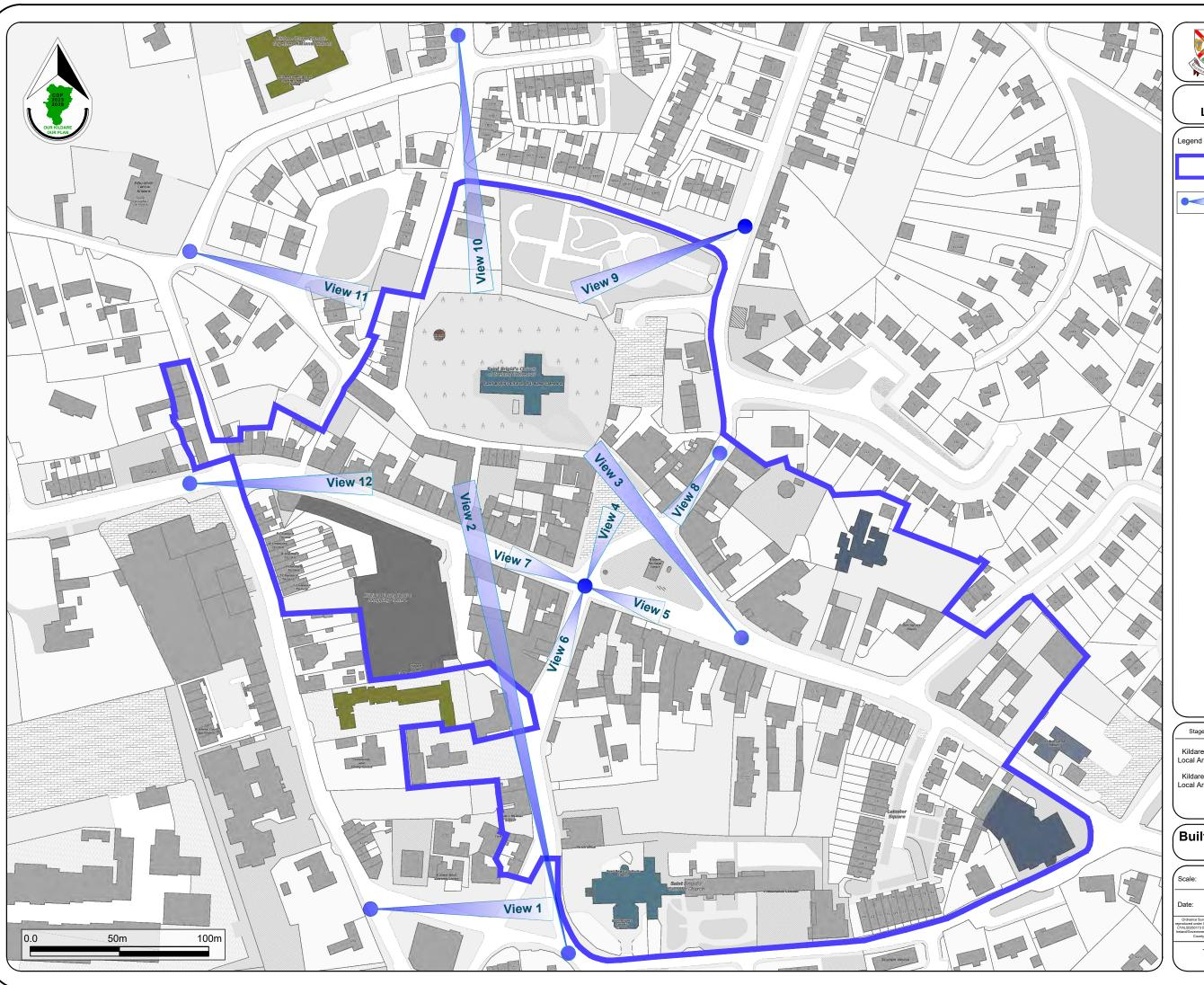
	Stage	Date	Description
	Kildare Town Local Area Plan	06/12/2023	Date the Plan comes into effect
1	Kildare Town Local Area Plan	26/10/2023	Plan adopted by Elected Members
			,

Movement and Transportation Car Parking Measures

Scale:	N.T.S.		Map Ref.:	7.5
Date:	October	2023	Drawing No.:	200/23/1394
reproduced un number CYAL502 Survey Ireland	rvey Ireland data nder OSi Licence 250173 © Ordnance d/Government of	Drawn by: M O'Loughl	Checked by	
Ireland/Kildare	County Council	Date: 26/10/20	122 Date: 26/40/202	3 Date: 26/10/2023









Kildare County Council Planning & Strategic Development Department Áras Chill Dara, Devoy Park, Naas, Co Kildare.

Kildare Town Local Area Plan 2023 - 2029



Kildare Town Architectural Conservation Area (ACA)



Architectural Conservation Area Views

Stage	Date	Description			
Kildare Town Local Area Plan	06/12/2023	Date the Plan comes into effect			
Kildare Town Local Area Plan	26/10/2023	Plan adopted by Elected Members			
(J			

Built Heritage and Archaeology ACA Views

1	Scale: N.T.S.			Map Ref.: 8.3			
	Date: October 2023		Drawing No.: 200/23/1399				
	Ordnance Surve reproduced under OS CYAL50250173 © 0 Ireland/Government	Drawn by: D Dolan		Checked by L Crawford		Approved by: J O'Reilly	

This drawing is to be read in conjunction with the written statement

